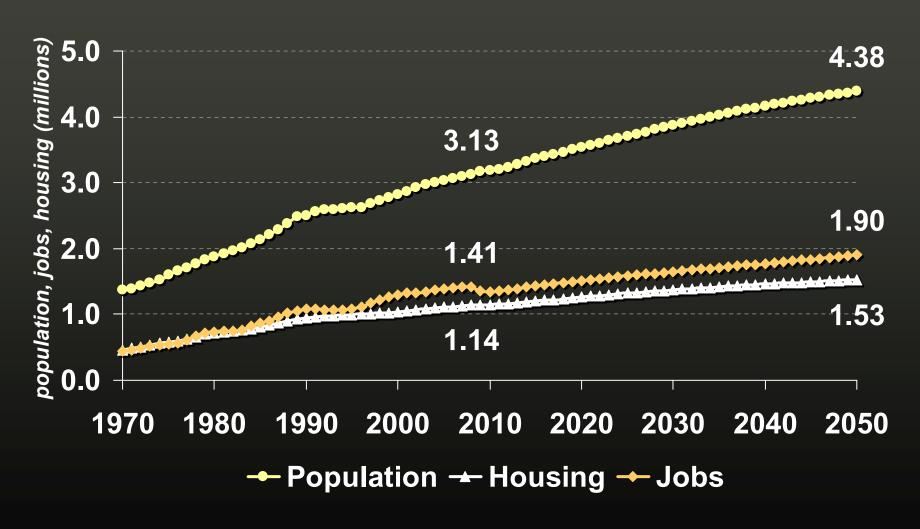


Purpose of the SANDAG Forecast



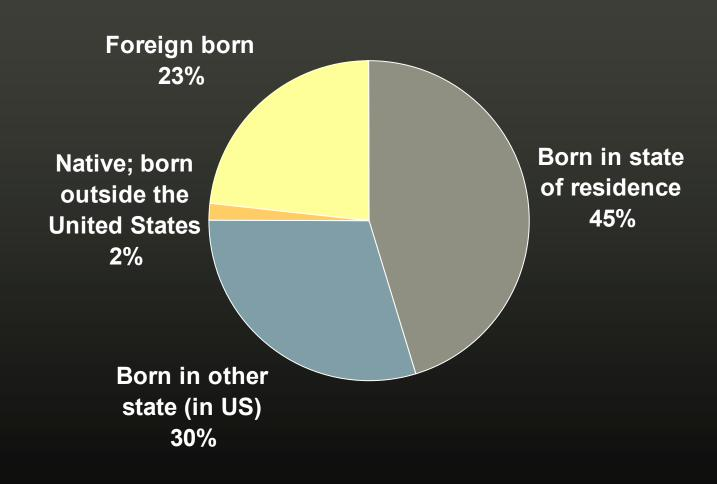


2050 Forecast: Population, Jobs, Housing



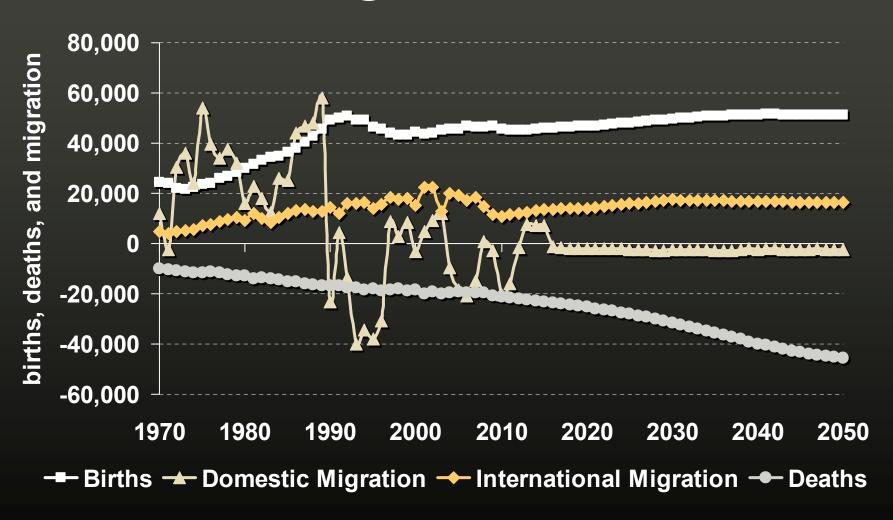
Source: SANDAG, 2050 Regional Growth Forecast (Feb 2010)

Today more than half of San Diegans were born outside of CA



Source: U.S. Census Bureau, Census 2000

But in the future, most growth will be home-grown.

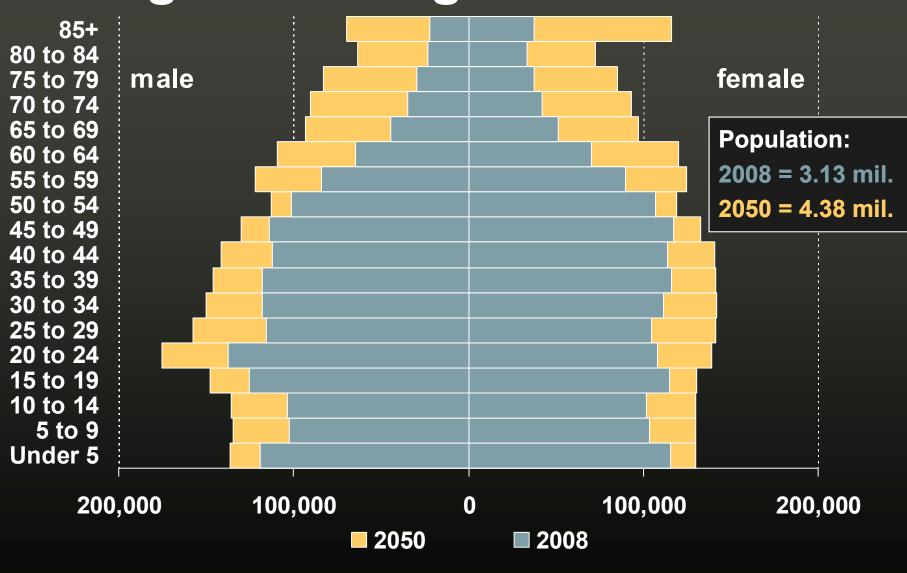


Source: SANDAG, 2050 Regional Growth Forecast (Feb 2010)

Aging Population

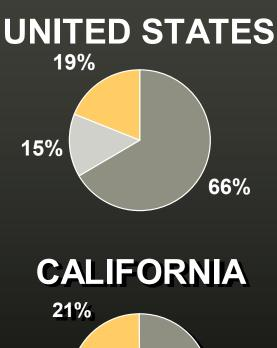


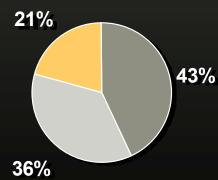
Source: SANDAG, 2050 Regional Growth Forecast (Feb 2010)



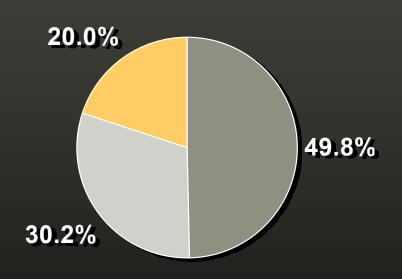
Race and Ethnicity

San Diego now a "majority minority" county









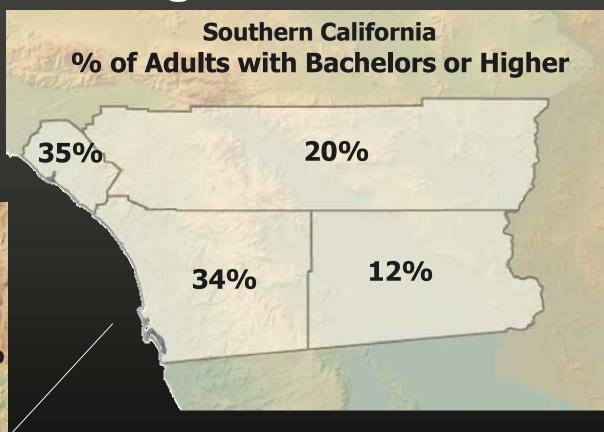
■ White

■ Hispanic

■ Other Race

Sources: U.S. Census Bureau, ACS (2008); SANDAG, Current Estimates (2009)

San Diegans are likely to have completed college

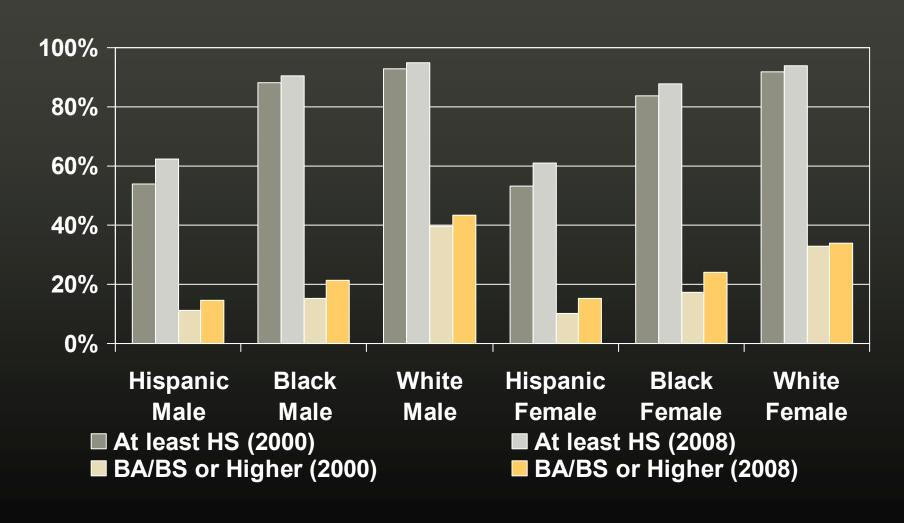


Nation: 27%

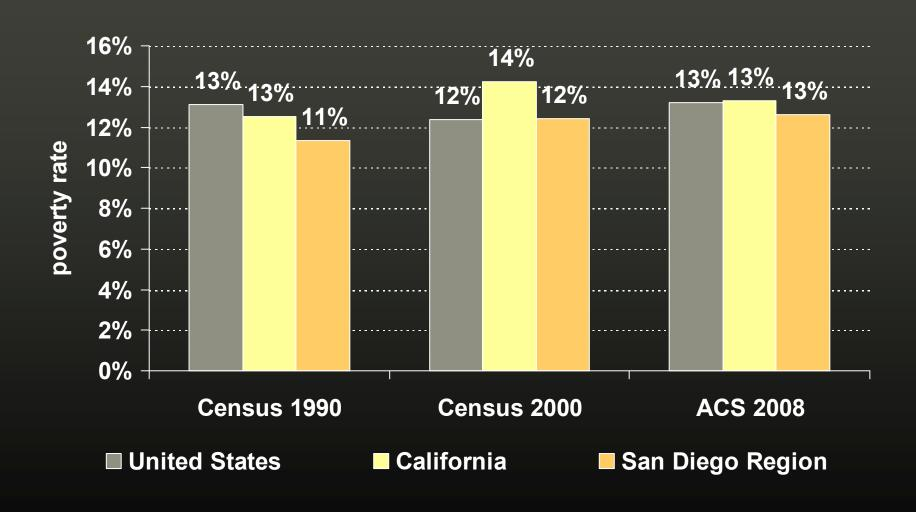
California: 30%

Sources: U.S. Census Bureau, ACS (2008)

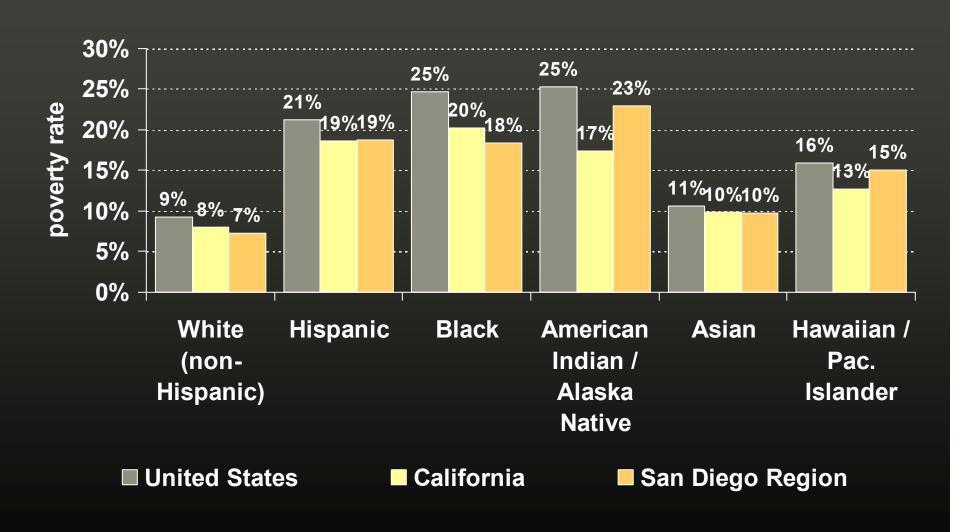
Disparities exist in educational attainment, but are shrinking.



Poverty rate...

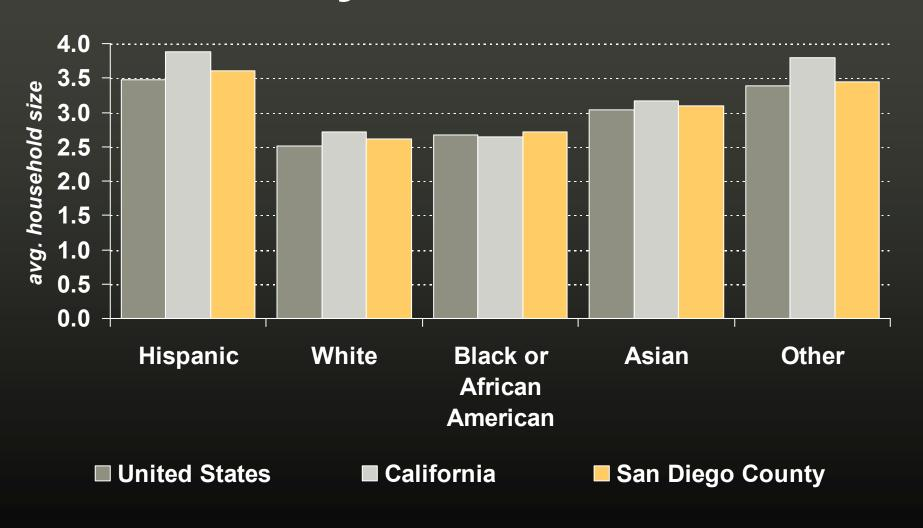


Poverty rate by race/ethnicity...



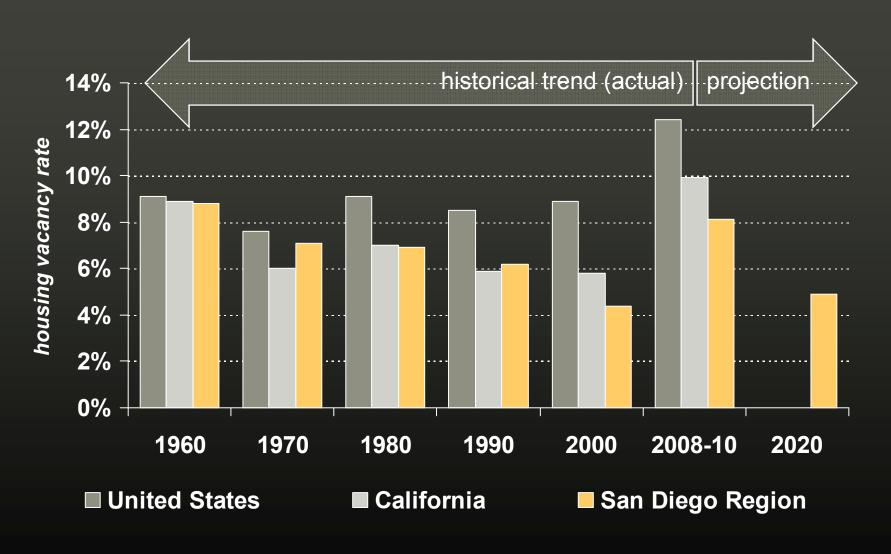
Sources: U.S. Census Bureau, ACS (2006-08)

Household size by race/ethnicity...



Sources: U.S. Census Bureau, ACS (2006-08)

Vacancy rate...

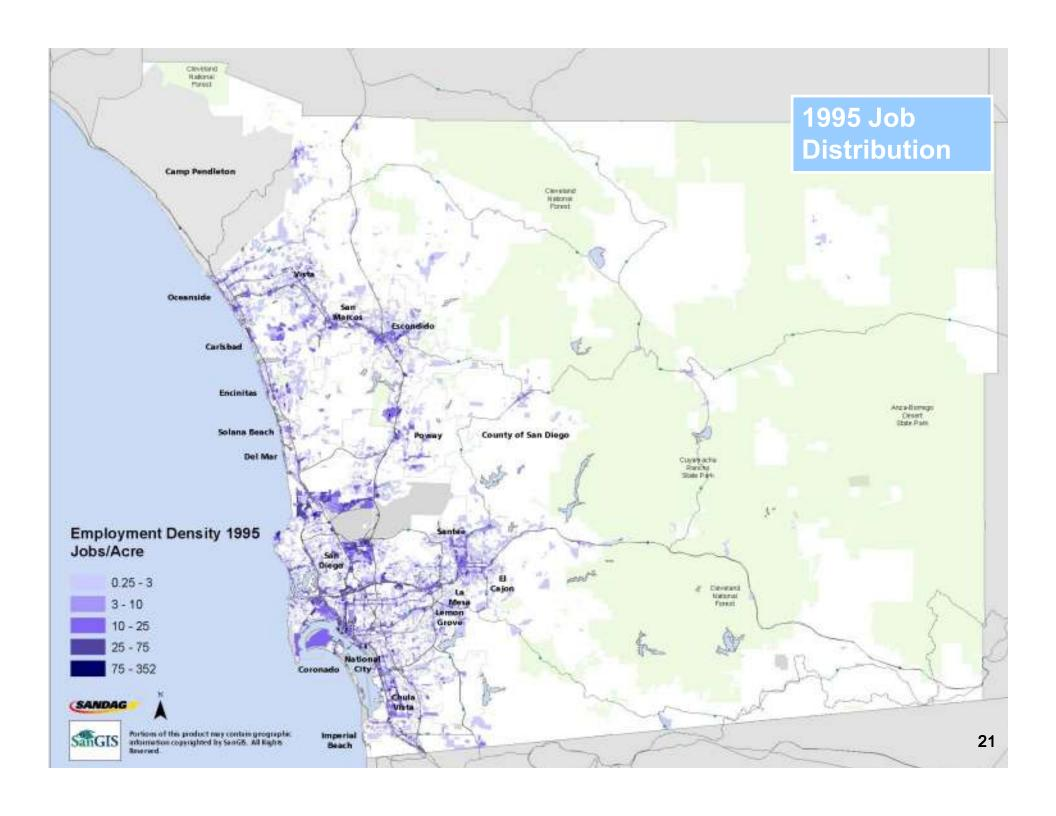


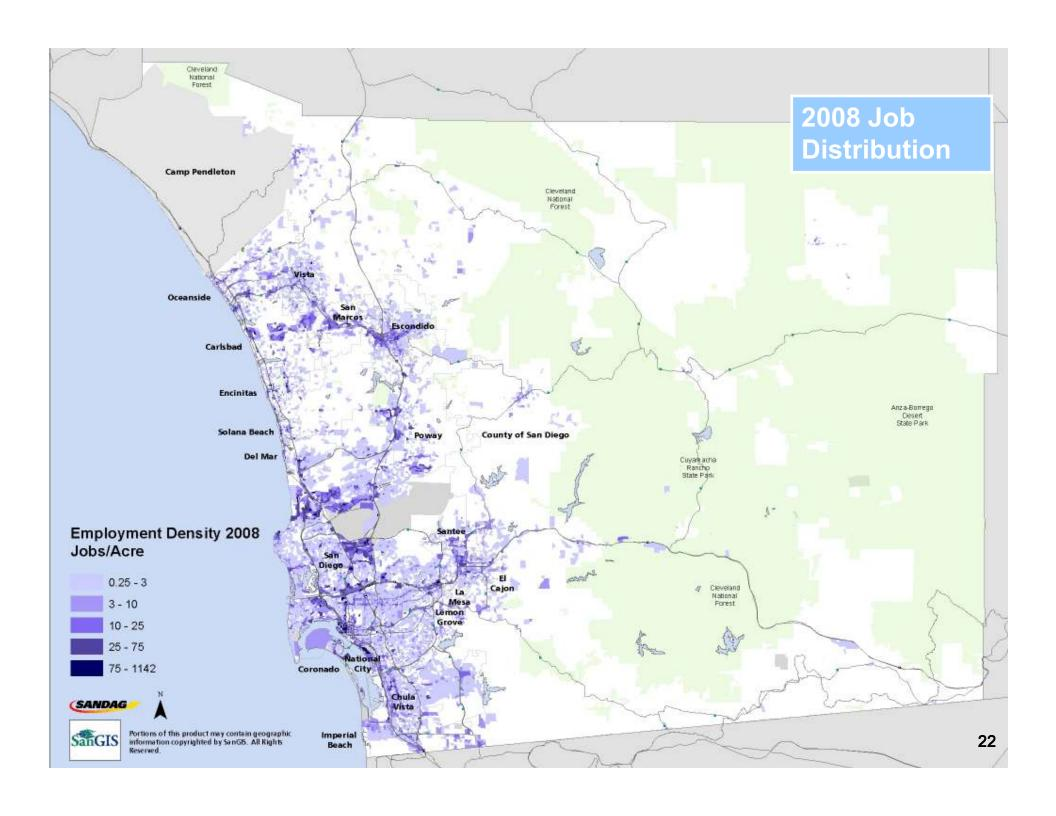
Where will the region grow?

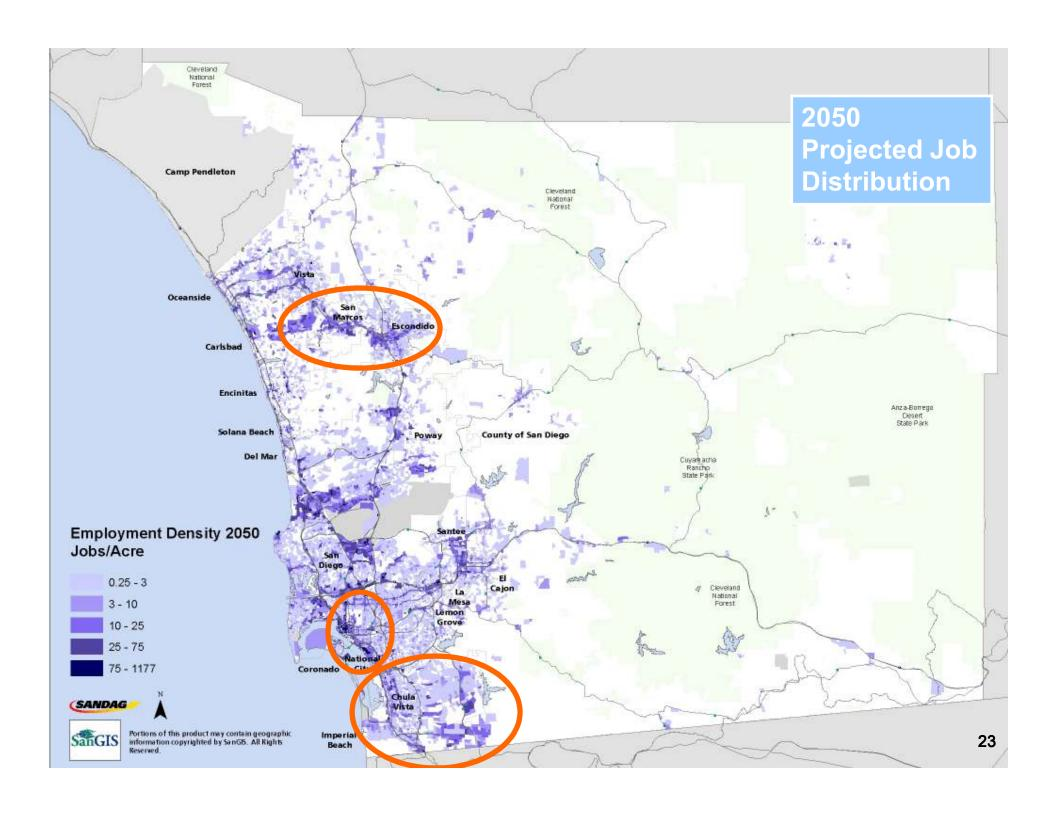


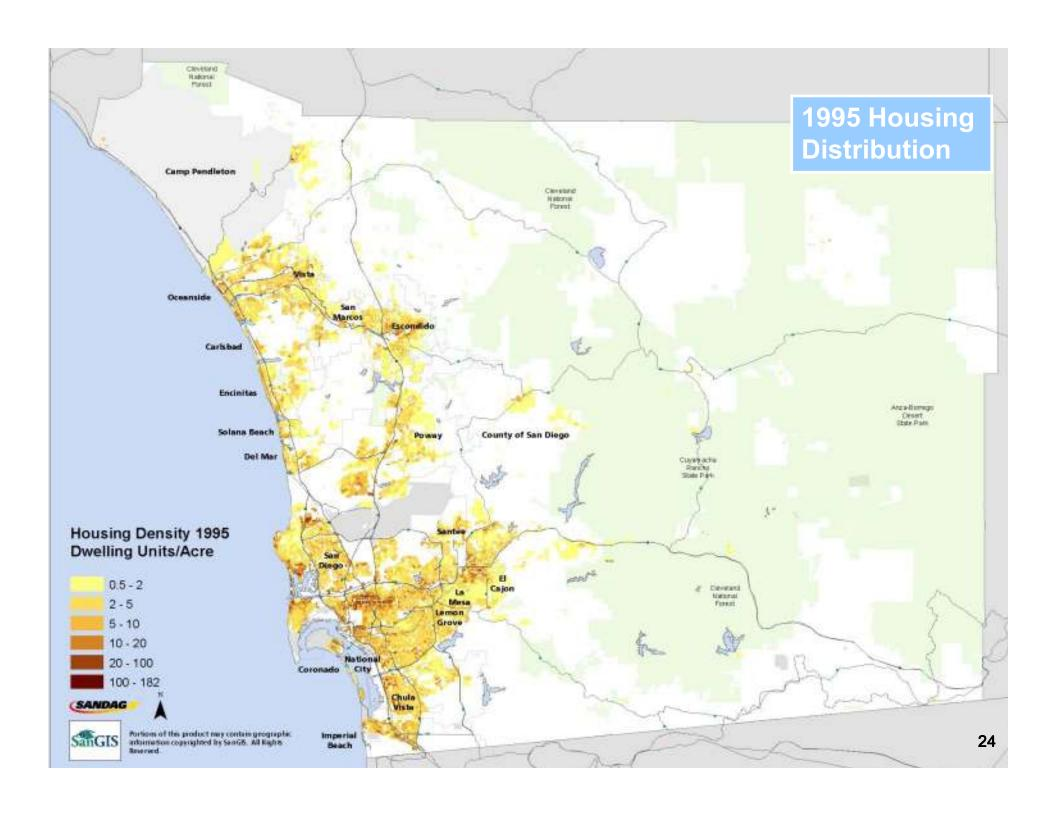
U.S./Mexico Border

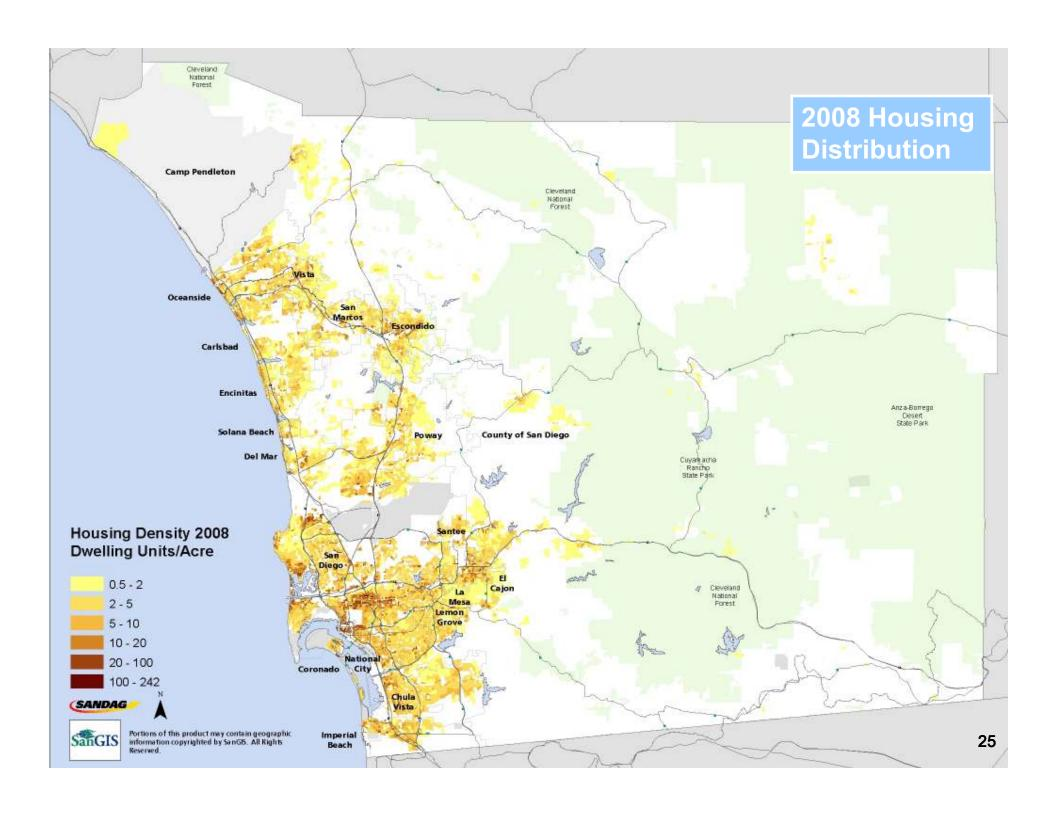


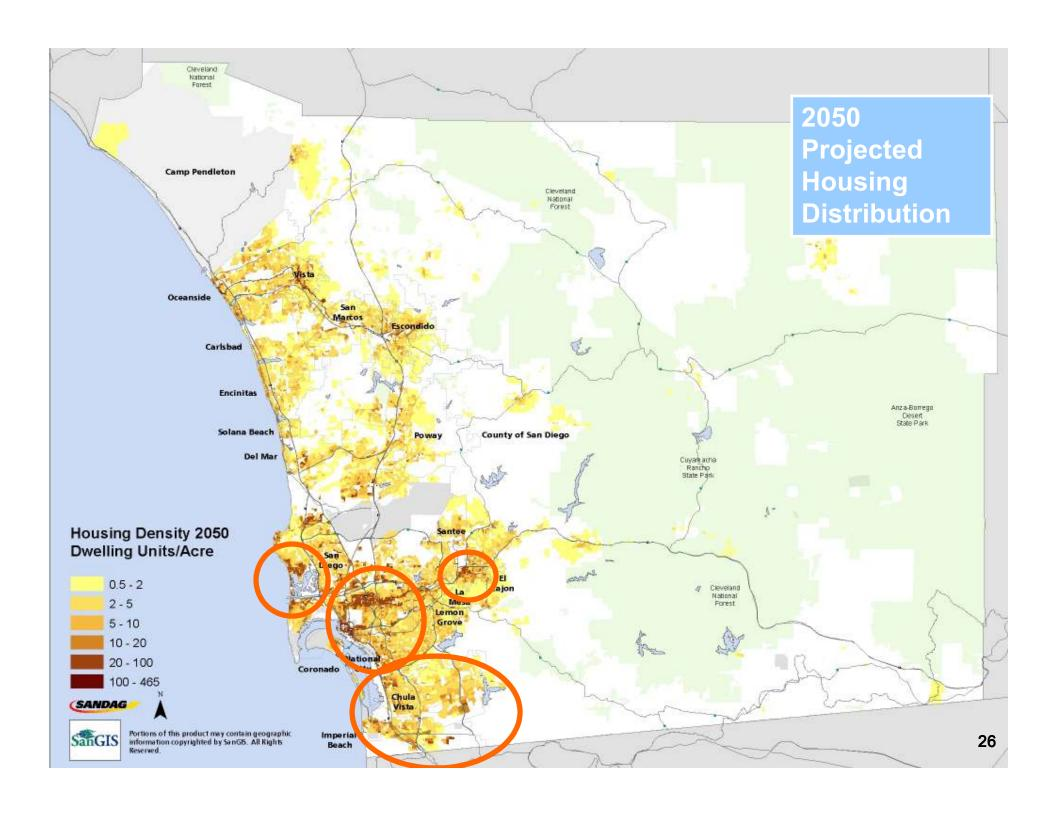






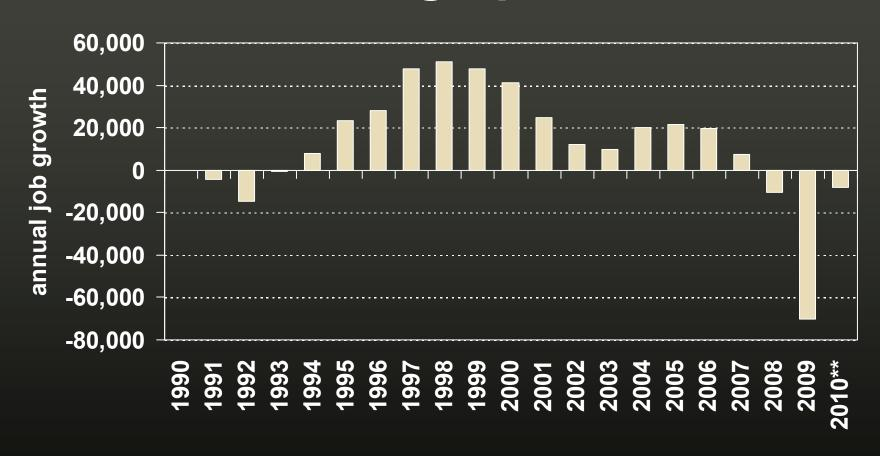




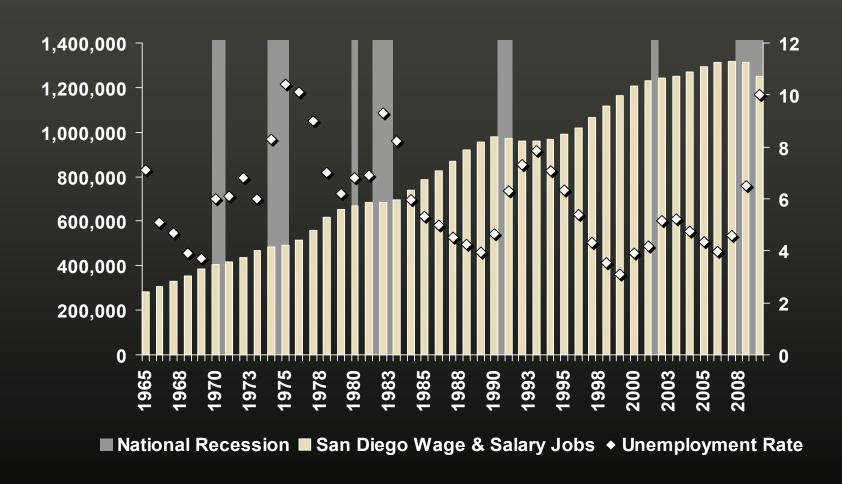


What sectors will grow?

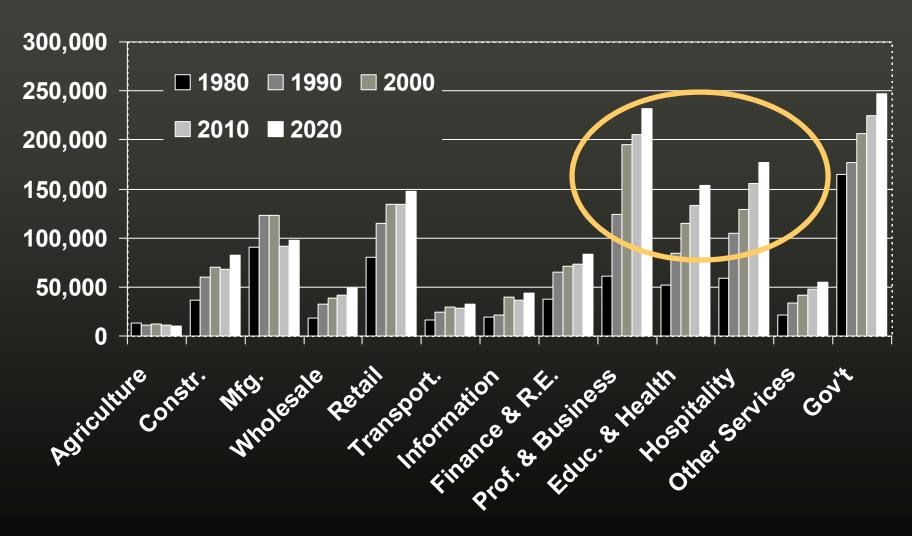
Job losses started in 2008, continued through present



San Diego Region weathered past booms and busts



Professional & Business, Hospitality, and Healthcare Expected to grow most



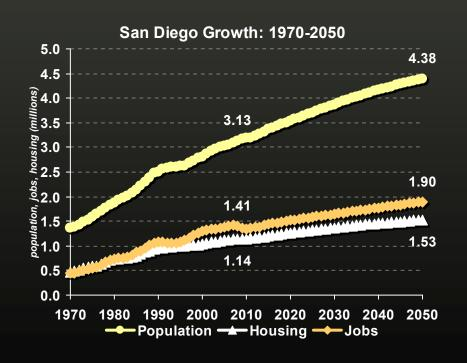
Summary / Outlook

Future Growth Areas

- Population:
 - Seniors
 - Hispanic
- Jobs:
 - Professional & Business
 - Healthcare
 - Hospitality
- Location:
 - Redev. in urban core
 - Southeast

Long-term outlook

 Recession will be long, but not forever





News

rEgion Newsletter

on your door more

Census Bureau to knock

February Board Actions

Report shows shifts in

regional land use and

Survive the Drive with

2004 Diamond Award

Meetings/Agendas

Working Group

Regional Traffic **Engineers Council** 3/11 Board of Directors

3/10 Regional Planning Technical Working

Employer Tool Kit SANDAG announces

ownership

recipients

3/9 Bicycle -

3/10 San Diego



go! Enter Keyword SITE MAP LINKS

Programs

Land Use and Regional Growth Transportation

Housing

Economics and Finance

Environment

Borders

Criminal Justice

Resources



Demographics and Other Data Maps and GIS


Publications

Services

Public Information Office Technical Assistance for Members **SourcePoint**

<u>RideLink</u>

FasTrak



Enter E-mail Address:

Subscribe

View newsletter

SANDAG provides the public forum for regional policy decisions about growth, transportation planning and funding, transit construction, environmental management, economic development, housing, open space, energy, public safety, and binational topics. SANDAG is this region's association of local governments composed of 18 cities and the county government, SANDAG policymakers are mayors, councilmembers, and a county supervisor from each of the region's 19 local governments.

FEATURED PROJECTS

What's the State of the Commute?

SANDAG releases evaluation of region's transportation system.

TransNet

New report issued on transportation projects.

Fransket

Survive the Drive

Help employees beat rush hour traffic.

Home | Site Map | Links | Help | Privacy Policy | Legal | Credits

SANDAG, 401 B Street, Suite 800, San Diego, CA 92101 ph: (619) 699-1900, fax: (619) 699-1905, webmaster@sandaq.org

Having problems viewing PDF files?

3/11 Executive Committee

TransNet Update 2005 [PDF]

San Diego County

